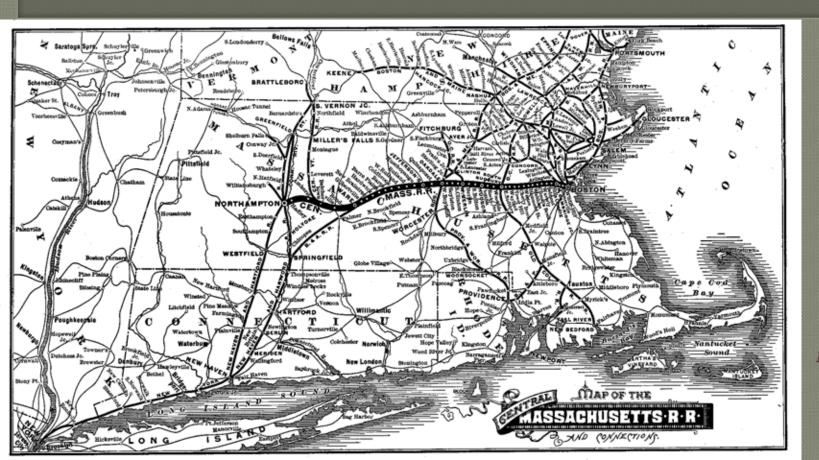
MASS CENTRAL RAIL TRAIL

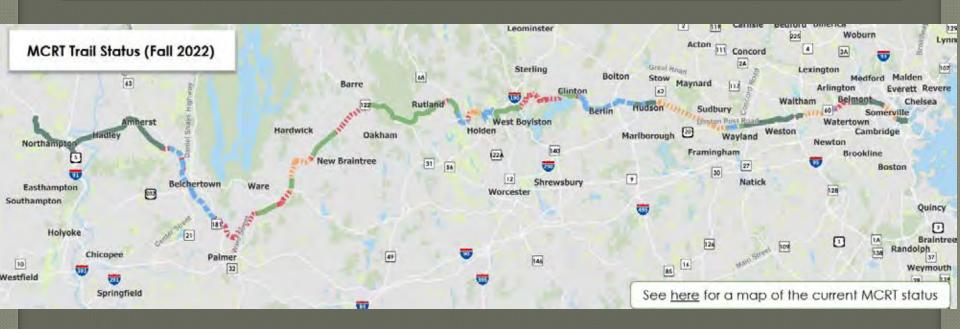
Update and Status

2024 Waltham Land Trust Annual Meeting





MCRT Across the State




- Northampton to Boston, 104 miles
- 60 miles open, 95 miles protected
- 18 connecting trails

MCRT - Wayside Branch Berlin to Waltham



Mass Central Rail Trail -Waltham to Berlin Section







For planning purposes only. Data from MassGIS, DCR, EOT Val Maps,

Waltham neighborhoods



Nov 12 Celebration with DCR



Current status in Waltham

- Ribbon cutting Nov 12 for core ~3.5 m segment
- Beaver St to 1265 Main, minus Linden Bridge
- Weston connection: Bridge and access to Jones Rd under construction. Anticipated completion date summer 2025.
- Gaps remain on the eastern & western portions

Beaver Street




Linden St bridge facing east



Middlesex Circle



Wayfinding signs (Lyman St)



Trail usage counter



Lexington St: Boston Kebab



Bacon Street



Waltham Highlands



Prospect Hill Rd: BofA parking lot




Tunnel under Border Rd




Bridge over I-95






2024 Moving Together Conference


Jones Rd pre-construction



Construction at Jones Rd



RR bridge at town line



Ride N2B, Sept 2024



Over a decade of stewardship



2014, at Middlesex Circle



Ribbon cutting 2024

